

## Planning Committee A

To be held on 7th March 2024

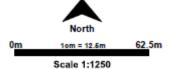
# 23/01647/FULM - Enterprise Rent-a-car, 15 Foss Islands Road, York

Erection of 3, 4, and 5 storey student accommodation building with associated car parking and access following demolition of existing buildings



#### Site Location Plan









© Crown copyright and database rights 2022 Ordnance Survey 100048957. The representation of road, track or path is no evidence of a boundary or right of way. The representation of features as lines is no evidence of a property boundary.

Supplied by: www.ukmapcentre.com Serial No: 232704 Centre Coordinates:461115,451497 Production Date: 03/02/2022 14:21:50



#### **Existing Buildings**







### Streetscene – Long Views





#### Views from City Walls









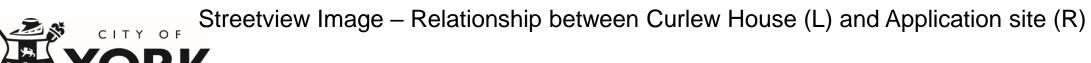
Site viewed from Elvington Terrace and Dunlin House





Streetview Image – South East Corner of Site









Streetview Image – South Elevation of Site – Looking Northwards.





Neighbouring Building – Dunlin House

Neighbouring Building – Curlew House







#### **Proposed Ground Floor**



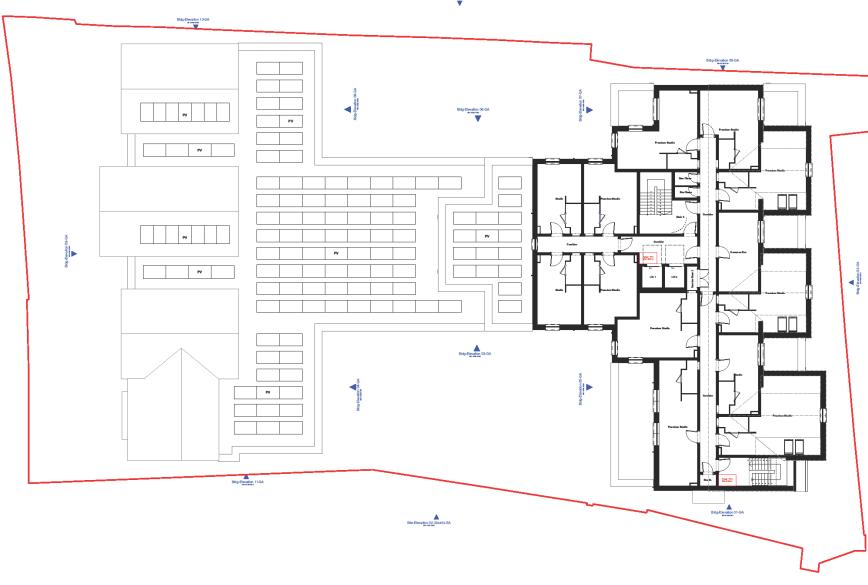






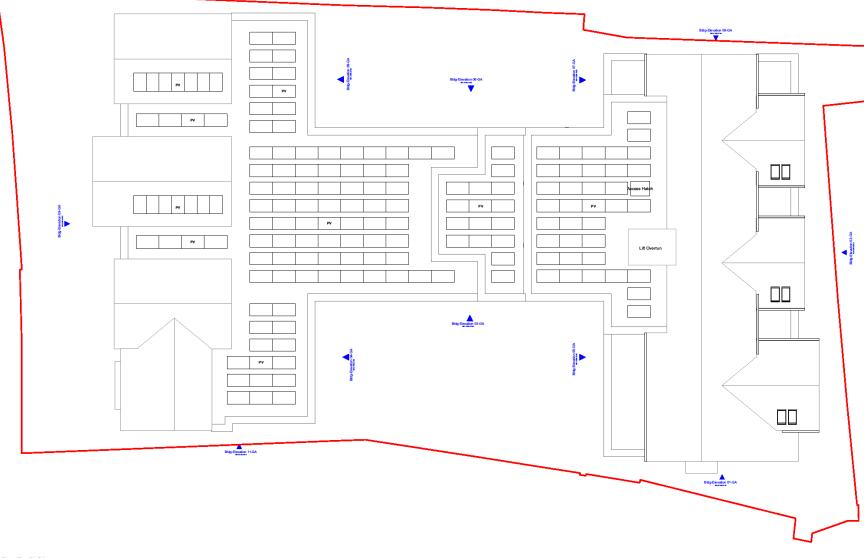


COUNCIL





Proposed Fourth Floor





#### Proposed Elevation 01 (Front)



Proposed Elevation 02 (Rear)





#### Proposed Elevation (North – Side)

GA-Site-Elevation 04 (North)





#### Proposed Elevations (South – Side)



GA-Site-Elevation 03 (South)



City of York Council Planning Committee Meeting - 7th March 2024

No.15 Foss Islands Road, York [7] Phyliminary [33] Review and Common Context-Elevations-Massing Model FIR420v305-300-3100-2305





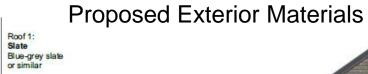






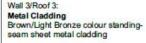






Wall 1: Clay Facing Brick Brown-multi stock e.g. lbstock Crowborough Multicoloured or similar





Windows/Doors and Ancillaries 1: Paint/PPC: Dark Grey colour

Windows/Doors and Ancillaries 2: Paint/PPC: Brown/Light bronze colour

Roof 2: Single Ply Membrane: Single-ply Membrane e.g. Sika Samafil Lead Grey or similar





